

A Two-Dimensional Velocity Dealiasing Algorithm for the WSR-88D

W. Dave Zittel, Zhongqi Jing Radar Operations Center, Norman, OK Nicholas Langlieb WFO, Great Falls, MT

65th Interdepartmental Hurricane Conference Feb 28th – Mar 5th, 2011, Miami, FL

2D Dealiasing IHC 2011

Outline

- WSR-88D Velocity Dealiasing Algorithms Strengths/Weaknesses
 - Baseline Velocity Dealiasing Algorithm (VDA)
 - Baseline Multiple PRF Dealiasing Algorithm (MPDA)
 - New 2-Dimensional Dealiasing Algorithm (VDEAL)
- ROC evaluation results & hurricane examples
- NSSL VCP 31 results & clear-air example
- Field test summer & fall 2011

Baseline Velocity Dealiasing Algorithm (VDA)

Strengths

- Fast
- Requires minimal amount of computer resources
- Works well in most situations
- Works with all Volume Coverage Patterns (VCPs) except VCP 121

Weaknesses

- Does not handle strong shears well
- Errors can be propagated azimuthally and radially
- Fails in moving clutter environments
- Fails in regions with weak signal and noisy velocities
- Fails in long-pulse clear air velocity data (VCP 31)

Multiple PRF Dealiasing Algorithm (MPDA) with VCP 121

Strengths

- Provides robust velocity dealiasing where more than one velocity estimate is available
- Provides nearly complete velocity coverage out to 125 n mi (230 km)
- Removes range folding at the start of second trip

Weaknesses

- Not well suited for fast moving, rapidly evolving storm systems
- Requires multiple scans of velocity data at same elevation angle
 - Limits number of unique elevation scans to 9
 - Lengthens volume scan time
- May have errors where only one velocity estimate is available, esp. at long range

2-Dimensional Velocity Dealiasing Algorithm (VDEAL)

Strengths

- Provides robust velocity dealiasing solutions for all VCPs except VCP 121 which uses MPDA
- Works well at all ranges
- Works much better in longpulse clear air (VCP 31) than Baseline VDA

Weaknesses

- Isolated regions may not be dealiased correctly if different from global environmental wind solution
- Requires substantial computer resources
- Does not work with sectorized PRFs

ROC Data Analyzed

- 15 precipitation events
 - 3 hurricanes
 - 5 squall lines
 - 7 circulations in ground clutter
- 520 velocity products

 0.5 deg elevation angle
 1 deg azimuthal resolution

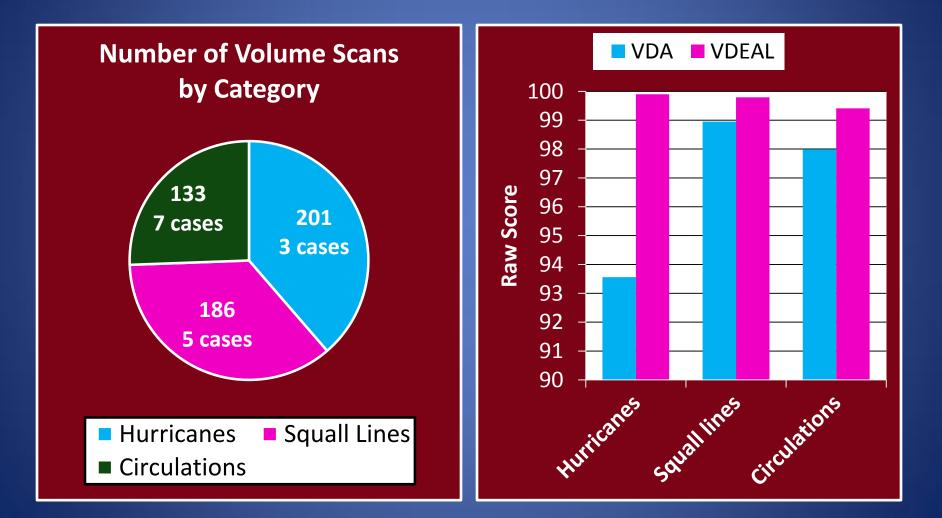
 VCPs 11, 12, 21, & 212

Scoring Methodology Used by NSSL and ROC

Each velocity product image starts with a score of 100 from which points are subtracted as follows:

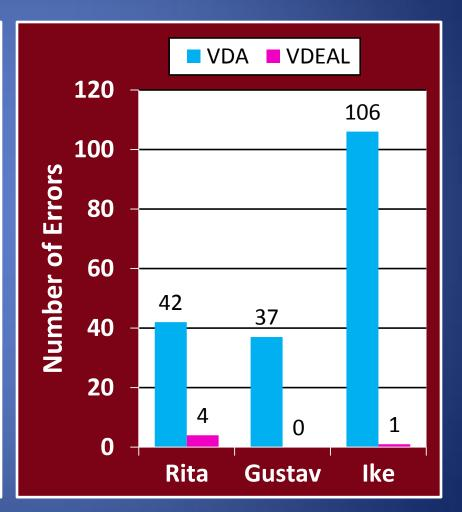
Description of Error	<u>Penalty</u>
Single gate or 2 adjacent gates	-1
Small radial spike (<3 km in length)	-2
Very small patch	−2 to −3
Small patch	−4 to −8
Large patch	−8 to −12
Swath of ~20°	−12 to −16
Swath of ~40°	−26 to −30
Swath of ~60°	−32 to −38
Swath of ~90° or larger	–40 to –50

ROC Results



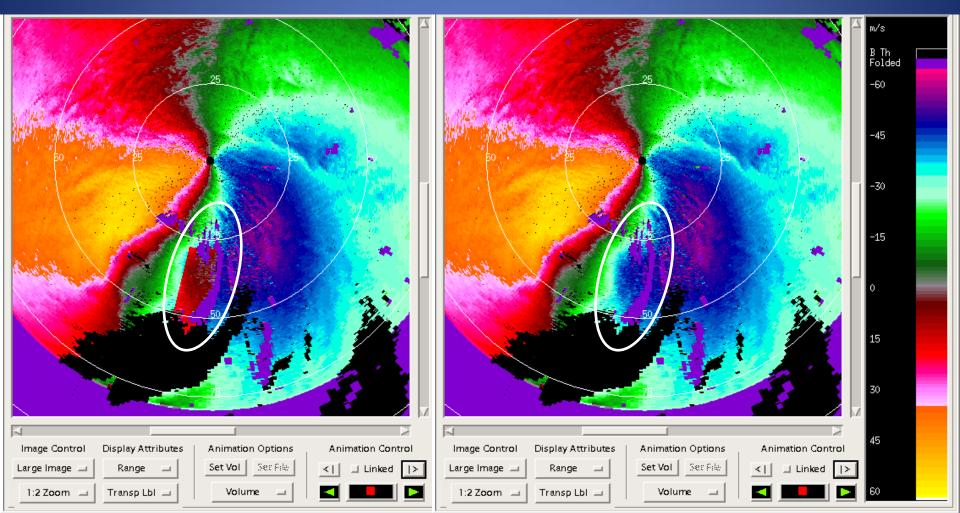
ROC Results (Cont'd) Hurricane Analysis

- Hurricane Rita (KLCH)
 - 24 September 2005
 - 62 Volumes
 - VCP 21
- Hurricane Gustav (KLIX)
 - 1 September 2008
 - 39 Volumes
 - VCP 212
- Hurricane Ike (KHGX)
 - 13 September 2008
 - 100 Volumes
 - VCP 212



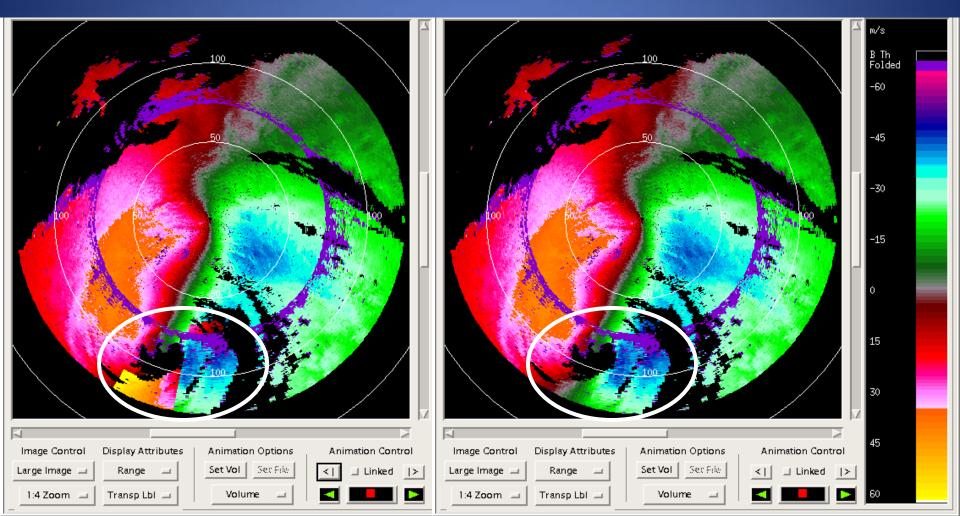
KLCH Hurricane Rita 24 Sep 2005, 06:33Z, VCP 212

Baseline VDA



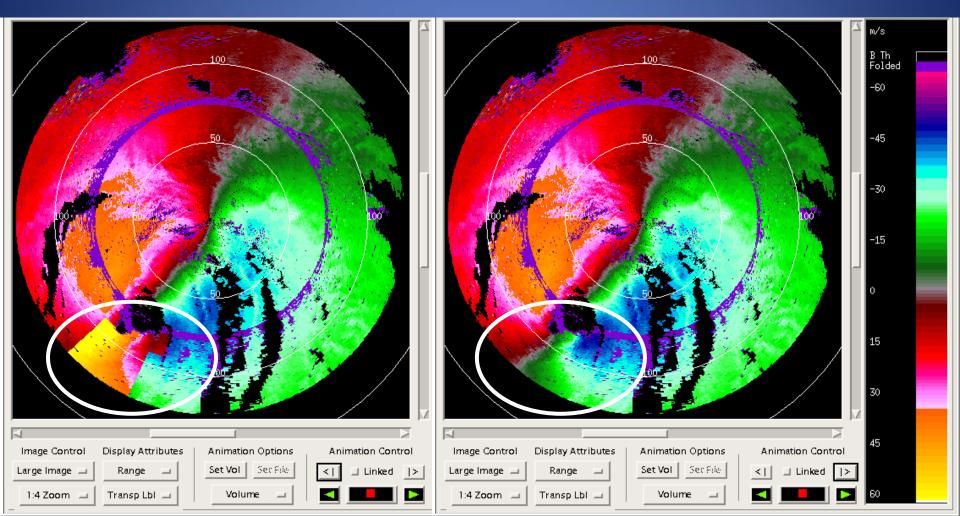
KLIX Hurricane Gustav 1 Sep 2008, 13:17Z, VCP 212

Baseline VDA



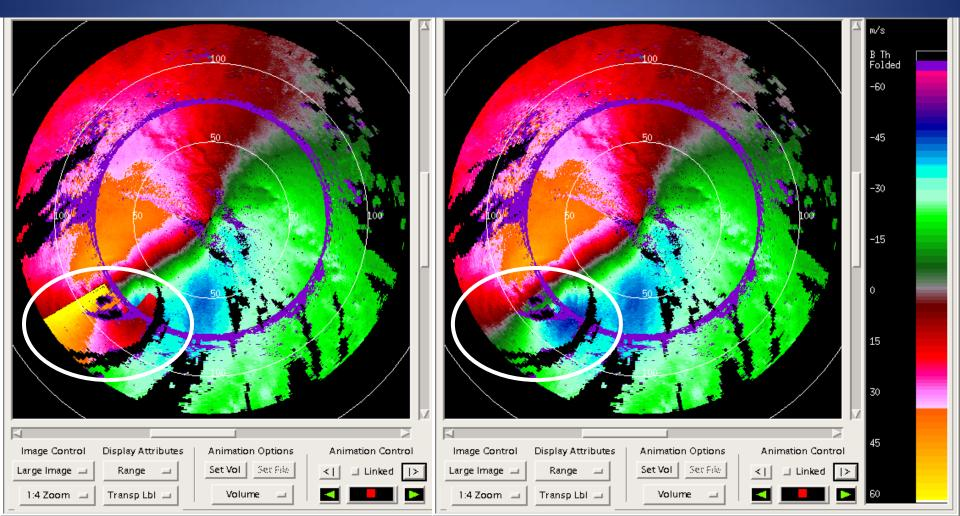
KLIX Hurricane Gustav 1 Sep 2008, 15:16Z, VCP 212

Baseline VDA



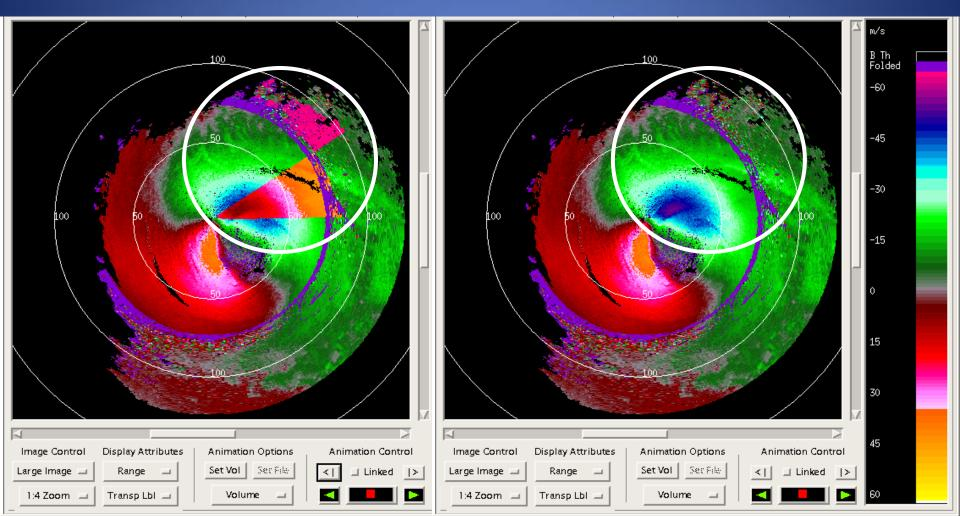
KLIX Hurricane Gustav 1 Sep 2008, 16:47Z, VCP 212

Baseline VDA



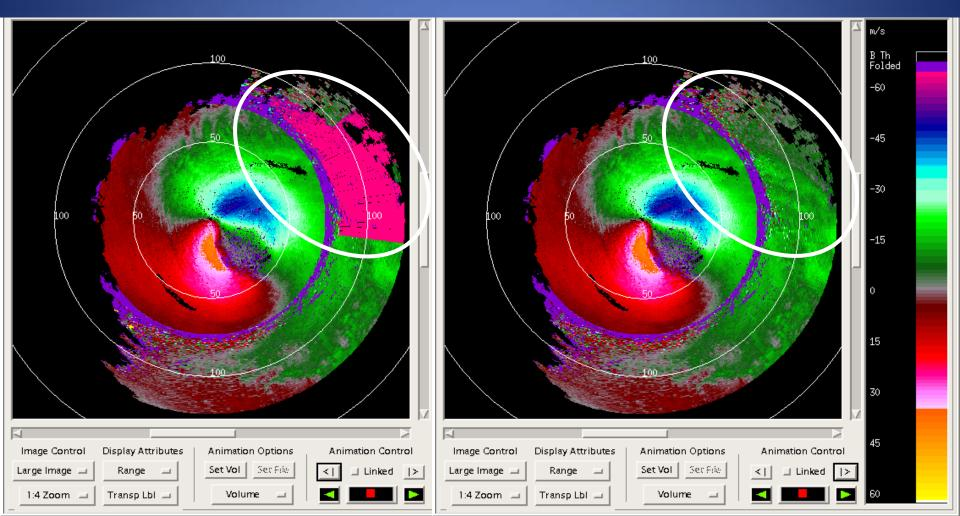
KHGX Hurricane Ike 13 Sep 2008, 06:12Z, VCP 212

Baseline VDA



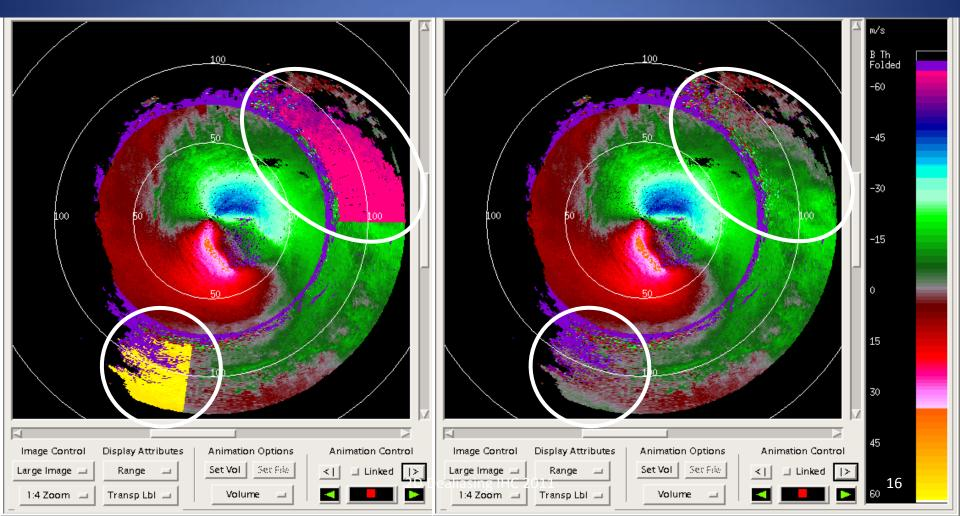
KHGX Hurricane Ike 13 Sep 2008, 06:21Z, VCP 212

Baseline VDA



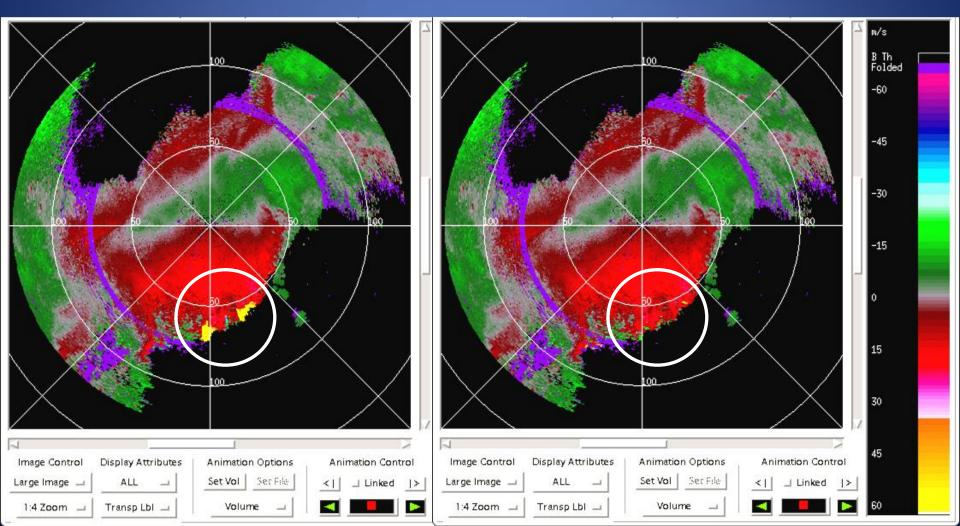
KHGX Hurricane Ike 13 Sep 2008, 06:45Z, VCP 212

Baseline VDA

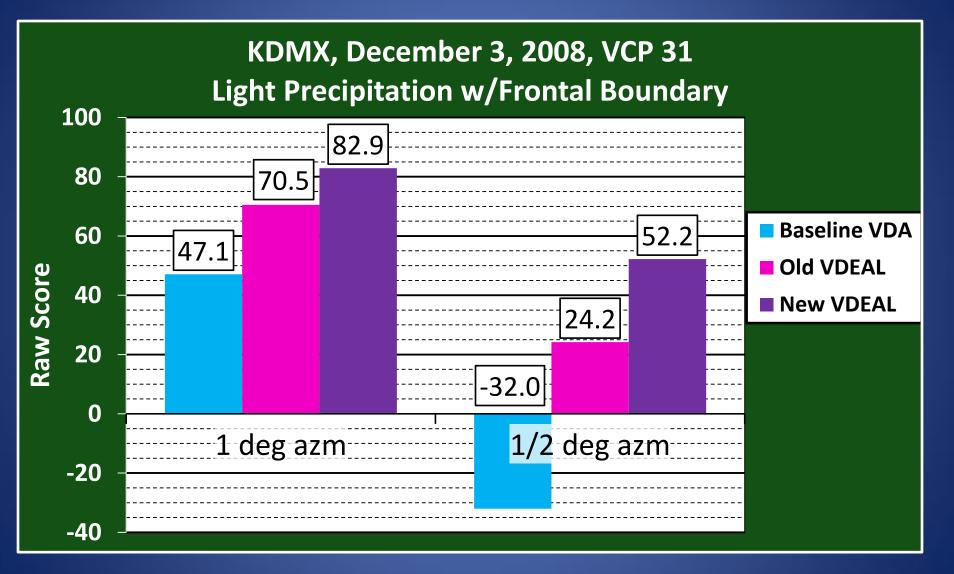


Outflow Boundary, Norman, OK

Baseline VDA



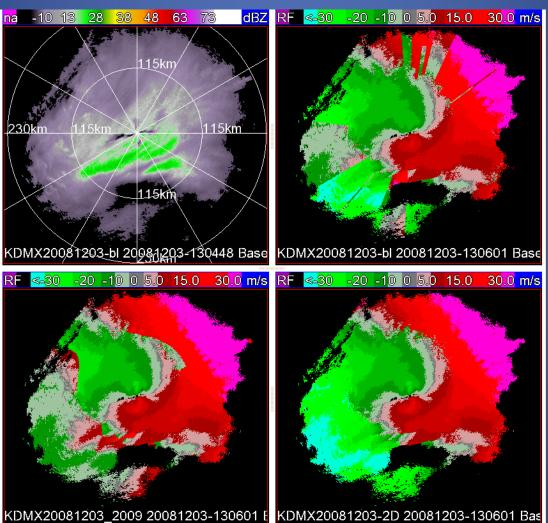
NSSL Results for VCP 31



KDMX, 3 Dec '08, 13:02Z, VCP 31, 1.5° Elev Frontal Boundary South of Radar

Reflectivity image

Velocity image from early version 2-D VDEAL



Velocity image from Baseline VDA

Velocity image from new version 2-D VDEAL

2D Dealiasing IHC 2011

Field Test of VDEAL

- Field test to run 1 June to 1 December, 2011
 - Coincide with hurricane season
 - Toggle will allow sites to switch between baseline
 VDA and new 2-D VDEAL
 - Looking for participation from 8+ sites
 - 4+ coastal
 - 2 mountainous
 - 2 other interior sites

Goals of VDEAL Field Test

- Obtain field experience with VDEAL at new sites under a broad range of meteorological conditions
- Obtain feedback from operational users
- Determine if VDEAL can replace the VDA for most VCPs or simply be an option

Exceptions

VCP 121 will continue to use the MPDA
 PRF sectoring will invoke VDA

Tentative Field Test Schedule

- December 2010/January 2011 obtain approval to conduct field test
- February to May 2011
 - Assemble test team 🗸
 - Formulate test plans/evaluation criteria
 - Solicit participation from field sites
- June 1 to December 1, 2011 conduct field test and begin data evaluation
- December 2011 to March 2012 conclude data evaluation, write final report, make recommendation
- If successful, determine when to deploy

Questions

Dave Zittel contact information:
 – Email: walter.d.zittel@noaa.gov
 – Telephone: 405-325-2187

National Weather Center Radar Operations Center 120 David L. Boren Blvd Norman, OK 73072

Supplemental Slides

Baseline Velocity Dealiasing Algorithm (VDA)

- Applies algorithm sequentially on a radial by radial basis
 - Saves a copy of last good dealiased radial
- Uses Environmental Wind Table to provide initial value for dealiasing
- Dealiasing proceeds along a radial using nearby velocity bins or an average of nearby bins that have already bin dealiased
- Checks for and attempts to correct unrealistic radial or azimuthal shears
- Assigns original velocity values to unresolved velocity bins

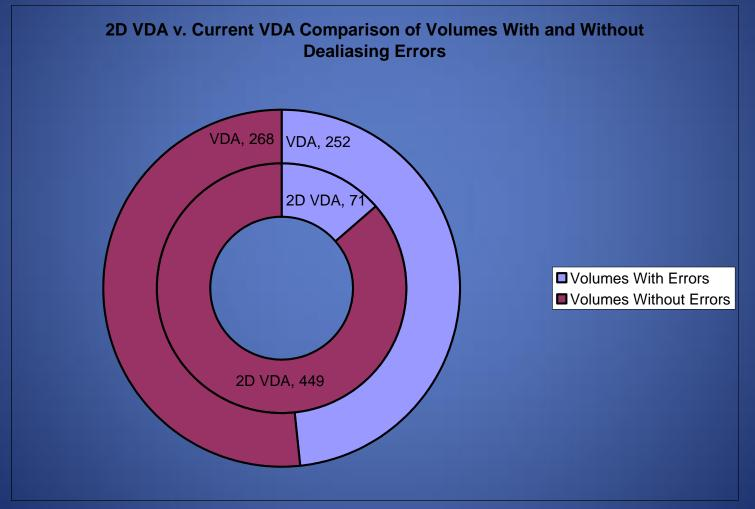
Baseline Multiple PRF Dealiasing Algorithm (MPDA)

- Algorithm sequentially acquires up to 3 velocity scans each with a different Nyquist velocity at the same elevation angle
- Uses environmental wind data to help with dealiasing
- First dealiases 3 velocity values, where available, for the same point in space to find a solution
- If no solution found from previous step, dealiases pairs of velocities from the 3 estimates or if there are only 2 velocities are available
- If no solution found from the previous step, dealiases velocity data where only 1 value is available
- Finally, If no acceptable solution found, puts in the best fitting velocity from any velocity field into the dealiased velocity field
- Checks between steps for unrealistic shears and isolated bins
- Values put in the output velocity field provide reference values for downstream dealiasing

2-Dimensional Velocity Dealiasing Algorithm (VDEAL)

- Uses least-squares approach to dealias velocity discontinuities simultaneously on a full velocity field
- Develops its own wind profile
- Develops a coarse (sub-sampled) global solution and then resolves discontinuities in smaller regions
- Assigns more weight to velocity differences near ±2V_N
- Assigns more weight to velocity differences in regions with low spectrum width than those with high spectrum width
- Temporarily removes velocity values from side-lobe contamination during dealiasing
- Dealiases separately regions connected by a narrow bridge of noisy data

Bulk Statistics VDA vs VDEAL from Applications Branch Study



Comparison of NSSL and ROC Analyses

<u>NSSL</u>

- All elevation angles
- Examined both 1 deg and ½ deg resolution velocity products
- Evaluated 1 clear-air; 5 precipitation events
 - VCPs 12, 31 & 212
 - Hurricane, squall line, storms,& frontal boundaries
 - ~920 1 deg velocity products
 - ~200 ½ deg velocity products



- 0.5 deg elevation angle
- Examined only 1 deg resolution velocity products
- Evaluated 15 precipitation events
 - VCPs 11, 12, 21, & 212
 - Hurricanes, squall lines, & tornadic storms
 - 520 velocity products